

SITE INFORM	ATION									
*SURVEY DA	ATE: July 30,	2013 *ADDRESS:	30832 Frog Creek Road							
*SURVE	YOR: Jim Stor	e *COUNTY:	Clay							
		*CITY:	Vermillion							
LOCATION DESCRIPTION: From Vermillion, intersection of South Dakota Highway 50 bi-pass and										
South Dakota Highway 19, North about 11 miles to 306th Street, turn left (West) about 3-1/2 miles to Frog										
Creek Road, turn right (North) about ¾ mile, on the right, (East) side.										
LEGAL DESCRIPTION: S 1/2, NW 1/4, 32 – 94 – 52 Pleasant Valley Twp.										
*QUARTER 1:	NW 1/4		Richard & Debra Peterson							
*QUARTER 2:	Discount Walles		30832 Frog Creek Road							
	Pleasant Valley	OWNER CITY:								
*RANGE: *SECTION:	<u>52</u> 32	OWNER STATE:								
ACRES:	78.55	OWNER ZIP: <u>57069</u> QUAD NAME:								
OWNER CODE 1:	P	QUAD NAME.								
OWNER CODE 1:	r									
OWNER CODE 3:										
HISTORIC SIGN	<u>IIFICANCE</u>									
*D	OE:	REGISTER NA	REGISTER NAME:							
*DOE DA			MULTIPLE PROPERTY NAME:							
REASON INELIGIBLE:										
			CATEGO	RY:						
NOMINATIO	N STATUS:	SIGNI	SIGNIFICANCE LEVEL 1: N S L							
DA	TE LISTED:	SIGNI	FICANCE LEVE	L 2: N	S	L				
REFERENCI	E NUMBER:									
HISTORIC DISTRIC	CT RATING: C or		ERIA 1: A B							
	PERIOD:		ERIA 2: A B							
			ERIA 3: A B							
		CRITE	ERIA 4: A B	C D						
SIGNIFICANCE NOTES:										
SIGNIFICANCE NO	, ieg:									

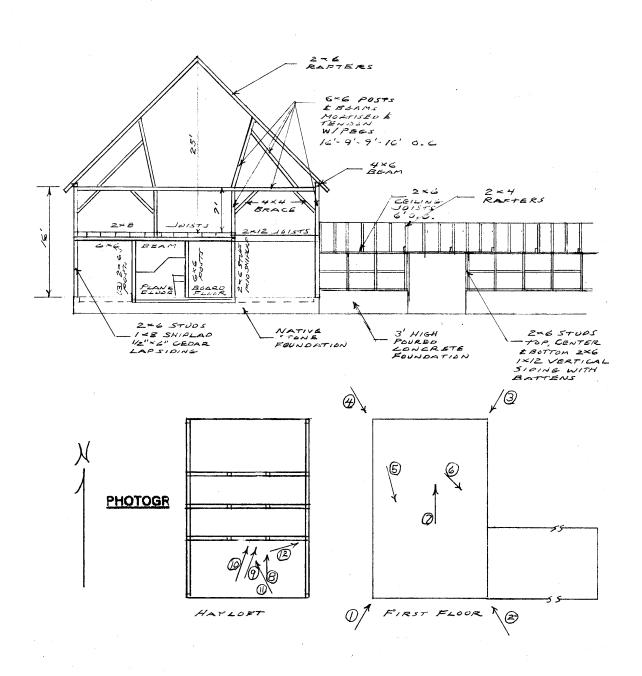
#### STRUCTURE DETAILS



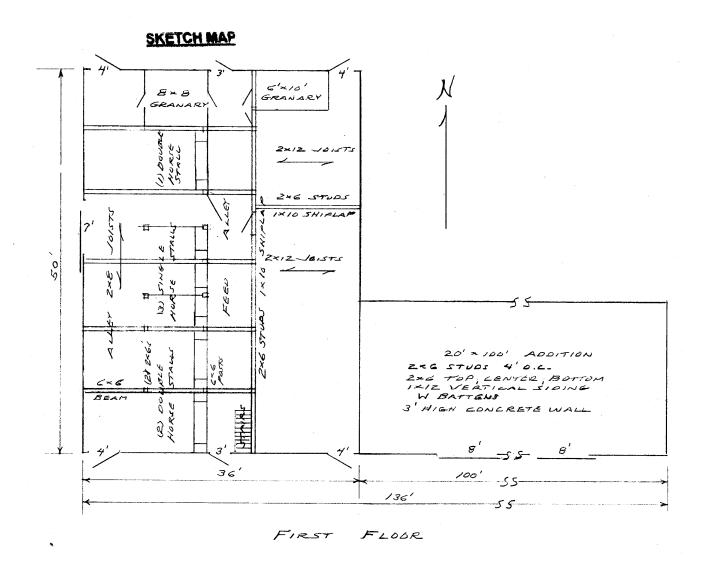
SHPO ID:									
*PROPERTY NAME:									
OTHER NAME:									
-									
			Native stone and						
CURRENT FUNCTION:	Vacant	FOUNDATION:	poured concrete						
			Steel roofing over						
CURRENT SUBFUNCTION:	Storage	ROOF MATERIAL:	cedar shingles						
HISTORIC FUNCTION:	Livestock barn	ROOF SHAPE:							
			Mortised posts and						
HISTORIC SUBFUNCTION:	Hay and grain storage	STRUCTURAL SYSTEM:	beams						
		CTVI F.	Post & beam						
			gable roof barn						
OCCUPIED:	No	TYPE:	Livestock barn						
	Yes with		2x6 studs, 1x8 ship lap and ½"x6"cedar						
ACCESSIBLE:	permission	WALLS:	lap siding.						
ACCESSIBLE.	permission	WALLS.	iap sidilig.						
STORIES:	2 S	IGNIFICANT PERSON:	J. O. Johnson						
*DATE OF CONSTRUCTION:	Late 1800's CUI	LTURAL AFFILIATION:	Norwegian						
ALTERER/MOVER NOTES	Out at a state Assessment to								
ALTERED/MOVED NOTES: Original site. Any milk cow stanchions has been removed. Roof covered with									
steel roofing over cedar shingles. Native stone foundation has been patched, plastered and replaced with									
poured concrete in places. A 20' x 100' addition has been added on the East side. Roof covered with									
steel roofing.									
INTERIOR NOTES: Two row	s of 6x6 posts with 6x6 b	eams and one 2x6 solid wall s	upport hayloft floor.						
The hayloft floor joists are 2x8' on the West 22' and run North to South. 2x12 floor joists run East to West									
on the East 14'. This part of the hayloft floor is 6" lower than the West side.									
OTHER NOTES: 2x6 stud walls, 1x8 shiplap and ½"x 6"cedar lap siding on all four walls. Rafters are									
2x6's . Rough sawn 6x6 Douglas fir posts and beams in the hayloft with 6x6 posts from the foundation to									
roof									
line. Theses posts support th	e 6x6 beams that are 7' a	above the hayloft floor. 4x4 an	gle braces on posts						
and beams. The posts and beams are all mortised and tendon with pegs. Windows are 9" x12"four light									
and 4"x24" four light. All of t	he 2x6's, 2x8's, 2x12's aı	nd roof sheathing are rough sa	wn cottonwood.						
*PHYSICAL NOTES: Barn is	in good condition.								
			or N						
*UTM EASTING:									
*UTM NORTHING:									



#### SKETCH MAP







#### **PHOTOGR**





PHOTOGRAPHER: Jim Stone ROLL NUMBER: DATE OF PHOTO: July 30, 2013 PHOTO NUMBER: 1
CAMERA DIRECTION: Looking NE, SW corner



PHOTOGRAPHER: Jim Stone ROLL NUMBER:
DATE OF PHOTO: July 30, 2013 PHOTO NUMBER: 2
CAMERA DIRECTION: Looking NW, SE corner





PHOTOGRAPHER: Jim Stone ROLL NUMBER: DATE OF PHOTO: July 30, 2013 PHOTO NUMBER: 3

CAMERA DIRECTION: Looking SW, NE corner



PHOTOGRAPHER: Jim Stone ROLL NUMBER: DATE OF PHOTO: July 30, 2013 PHOTO NUMBER: 4

CAMERA DIRECTION: Looking SE, NW corner





PHOTOGRAPHER: DATE OF PHOTO:

Jim Stone July 30, 2013

**ROLL NUMBER: PHOTO NUMBER:** 

First floor, looking SW, 6x6 post, 6x6 beam, 2x8 joists and horse stalls

CAMERA DIRECTION: on West side.



PHOTOGRAPHER: DATE OF PHOTO:

Jim Stone July 30, 2013

**ROLL NUMBER: PHOTO NUMBER:** 

First floor, looking SE on East side, note rough sawn 2x12 floor joists and 8' sliding door CAMERA DIRECTION: framed to 4' swing door





PHOTOGRAPHER: **DATE OF PHOTO:** 

Jim Stone July 30, 2013

**ROLL NUMBER: PHOTO NUMBER:** 

First floor, looking North, in center feed alley, note granaries on each side on North wall.

**CAMERA DIRECTION:** 



PHOTOGRAPHER: DATE OF PHOTO:

Jim Stone July 30, 2013

**ROLL NUMBER: PHOTO NUMBER:** 

Hayloft. looking North, 6x6 beam on 6x6 post supporting 6x6 post up to hip, all mortised and

CAMERA DIRECTION: tendon with pegs.





PHOTOGRAPHER: DATE OF PHOTO: July 30, 2013

Jim Stone

**ROLL NUMBER: PHOTO NUMBER:** 

Hayloft. looking NE, 6x6 beam on 6x6 post supporting slanted 6x6 CAMERA DIRECTION: post to roof hip.



PHOTOGRAPHER: DATE OF PHOTO:

Jim Stone July 30, 2013

**ROLL NUMBER: PHOTO NUMBER:** 

10

Hayloft. looking NE, 6s6 beam on 6x6 post supporting 6x6 post up to hip, all mortised and

CAMERA DIRECTION: tendon with pegs.





PHOTOGRAPHER: DATE OF PHOTO:

Jim Stone July 30, 2013

**ROLL NUMBER: PHOTO NUMBER:** 

11

Hayloft. looking NW, 6x6 beam on 6x6 post supporting 6x6 post up to hip, note all of the 4x4 bracing also mortised CAMERA DIRECTION: and tendon, no pegs



PHOTOGRAPHER: DATE OF PHOTO: Jim Stone July 30, 2013

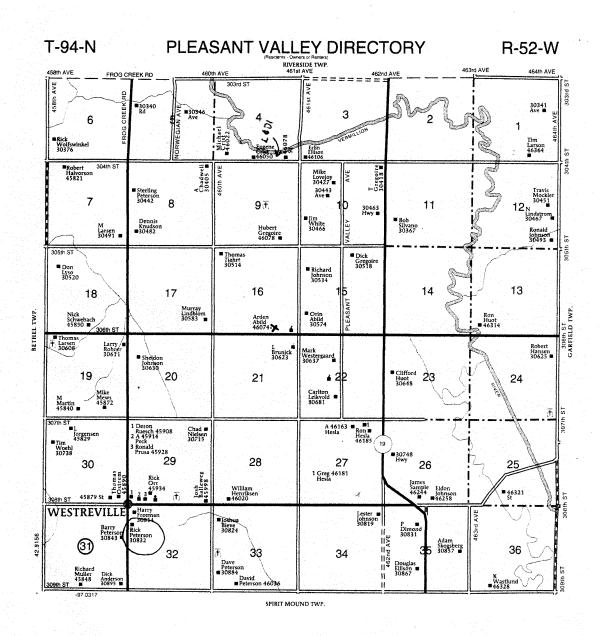
**ROLL NUMBER: PHOTO NUMBER:** 

12

Hayloft. looking NE, 6x6x16' post in wall on 6 supporting 6x6 beam and 4x6 beam on top of wall, all mortised and

CAMERA DIRECTION: tendon with pegs.





© Farm & Home Publishers, Ltd. 31 CLAY CO., SD



#### **HISTORY**

This farm located in the NW ¼ of Section 32, Pleasant Valley Township, Clay County was homesteaded by Nels Thompson.

The 1894 Clay County Atlas lists J. O. Johnson as the owner.

The 1901 Clay County Atlas lists William W. Park as the owner.

The 1912 Clay County Atlas lists Hans Skonhovd as the owner.

The 1924 and 1937 Clay County Atlas lists Henry Witt as the owner.

The 1948 and 1956 Clay County Atlas lists Henry J. Witt as the owner.