

SITE INFORMATION

*SURVEY DATE: January 15, 2013 *SURVEYOR: Jim Stone

*ADDRESS:	30361 Greenfield Road
*COUNTY:	Clay
*CITY:	Beresford

LOCATION DESCRIPTION: From Vermillion, South Dakota Highway 50, East 2 miles to Greenfield Road, Turn left (North) 14 miles, on left (West) side, vacated place

LEGAL DESCRIPTION: <u>SE¹/4</u>, 3 – 94 – 51 Garfield Twp.

*QUARTER 1:	SE 1/4		<u>.</u>	OWNER NAME	: L'nora	a Byl	ande	er				
*QUARTER 2:			OW	NER ADDRESS	: <u>114 N</u>	I. Wil	low	Stre	et			
*TOWNSHIP:	Garfield			OWNER CITY	: Vermi	llion						
*RANGE:	51			OWNER STATE	: South	Dak	ota					
*SECTION:	3			OWNER ZIP	: 57069							
ACRES:	156.47			QUAD NAME	:							
OWNER CODE 1:	Р											
OWNER CODE 2:												
OWNER CODE 3:												
HISTORIC SIGNI	FICANCE											
*DC	DE:			REGISTER I	NAME:							
*DOE DAT	ГE:			MULTIPLE F	PROPERT	Y NA	AME:					
REASON INELIGIBI	_E:											
					C	CATE	GOF	RY:				
NOMINATION	N STATUS:			SIG	NIFICANC	E LE	EVEL	. 1:	Ν	S	L	
DAT	E LISTED:			SIG	NIFICANC	ELE	EVEL	. 2:	Ν	S	L	
REFERENCE	NUMBER:											
HISTORIC DISTRIC	T RATING:	C or	NC	CRI	TERIA 1:	Α	в	С	D			
	PERIOD:			CRI	TERIA 2:	Α	в	С	D			
				CRI	TERIA 3:	Α	В	С	D			
				CRI	TERIA 4:	Α	В	С	D			
SIGNIFICANCE NOT	ES:											

STRUCTURE DETAILS

* = REQUIRED FIELD



SHPO ID:			
*PROPERTY NAME:			
OTHER NAME:			
CURRENT FUNCTION:	Storage	_ FOUNDATIO	
CURRENT SUBFUNCTION:	Storage	ROOF MATERIA	Galv. steel roofing over cedar L: _shingles
HISTORIC FUNCTION:	Livestock barn	ROOF SHAP	E: Gable
HISTORIC SUBFUNCTION:	Hay and grain storage	STRUCTURAL SYSTE	M: Balloon framing
		STYL	Western feeder E: barn
OCCUPIED:	No	ТҮР	E: Livestock barn
ACCESSIBLE:	Yes with permission	WALLS:	2x4 studs with 1x6 #106 drop siding
STORIES:	2	SIGNIFICANT PERSON:	Erick Messler
*DATE OF CONSTRUCTION:	1900 to 1920 CU	ILTURAL AFFILIATION:	Swedish

ALTERED/MOVED NOTES: Original site. Roof covered with 26" galvanized corrugated steel roofing. 16'x28' lean-to added on the West side and 12' x 28' lean-to added on the East side.

INTERIOR NOTES: Has two rows 6" round posts, with (2) 2x6's for a beam on the West and (1) 2x6 for a

beam on the East. One row of 6" posts and a 2x4 to support the center of the rafters in the East lean-to. 2x6 floor joists for hayloft floor. Two rows of 2x4 posts with 2x4 beam to support the center of rafters in hayloft.

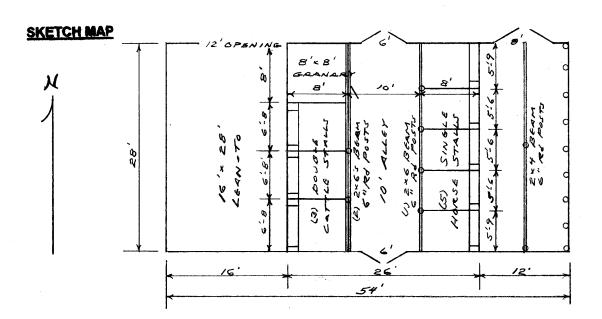
OTHER NOTES:	2x4 stud walls with	1x6 #106 drop siding	y in the center of	of the barn.	2x6 studs and 1x6
#106 drop siding	in the West addition.	6" round posts, 3'	6" O. C. and 1x	6 106 drop s	iding in the East

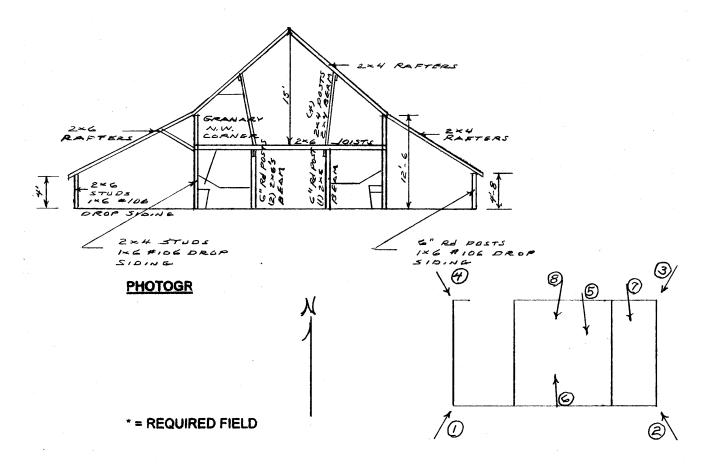
lean-to. Rafters are 2x4's except the West lean-to where they are 2x6's. No windows. Five single horse stalls, three double cattle stalls and granary in the NW corner are still in place. Granary in hayloft is still in place in the NW corner. All of the 2x4 studs and rafters, 2x6 studs and rafters and beams are rough sawn cottonwood.

*PHYSICAL NOTES: Barn is in very poor condition.

*UTM ZONE: ______ *RESTRICTED: Y or N *UTM EASTING: ______ *UTM NORTHING: _____















DATE OF PHOTO:

Jim Stone January 15, 2013

PHOTO NUMBER: 4 CAMERA DIRECTION: Looking SE, NW corner





PHOTOGRAPHER: DATE OF PHOTO: Jim Stone January 15, 2013 ROLL NUMBER: PHOTO NUMBER:

PHOTO NUMBER: 5 First floor, center area, looking South, horse CAMERA DIRECTION: stalls on East wall.








PHOTOGRAPHER: _ DATE OF PHOTO: Jim Stone January 15, 2013 ROLL NUMBER: PHOTO NUMBER:

7

First floor, East lean-to, looking SE, no foundation, posts 3'-6" O. C. and siding for

CAMERA DIRECTION: walls.





7-94-N		GLENW	NRECTORY		R-51-W
303rd ST y A L L L L L L L L L L L L L L L L L L	5 Gordon R Johnson 30372	Christopher W Kinger 46629 His 4 4 4 Nick 97076 Work 97076	Carlson Woltjer 30332 30337 3 3034 Terry Jensen Gary 46718 46730	08 2 030560 030560 0000000000	■46913 Lcon ■ with Hansen with 469755 46975 469
304th ST Cheforff 46469 Todd W 100437 7 Berg W 30437	Orland Sternguist = 30472 Bermis Occonnell 46504 46504 30485	Public Christensen 30404 9	Alden Iundquist 46733 10	© Schurch 30433 = NEWDALE ST	======================================
305th ST Bear B 30535 18 Frickson	Hamsen Josti2 17 HUB CITY Mraden w45502 HUS Citry	Dean Lindstrom 30524 16 Puane Lundquist 46638 46654	■Roland Gyfe 30534 15 46776 St ■	Randall Jensen 30540 14 Laylor fensen 46820 46886	©Charles 50514 30536 Ave 30535 13
300th 57 ■Don Lindstrom 30624 19	46507 Fy 54 97-0 20 Neton 30691 30692 Spike 9 20 20 20 20 20 20 20 20 20 20	21	M Doug Hamersma Hays 446741 22 Brian Jensen 46750 46782	23 Kendal Swee ■46836 ∓	24 46904 Erssen 5t =40958
Herry Whetchel 46442 46442 Hansen 46415 30	- ■46344 Bichard 307th ST Ind 30720 MARSHALL TOWN ST 	Mike 200224 James Danielson 30750 	s 27 Hein 30768	Mockfield Mockfield Mockfield Mark Mark Mark Mark Mark Mark Mark Mark	25 Eric Alexander #49926
300th ST	Craig Forest 30833 Isi Isi Isi Isi Isi Isi Isi Isi Isi Isi	33 Larry Larson 30869 = David Alexander 30872	Curtis Fickbohm 30836 34 30679 Rd =	Don ■ lensen ■ Reid 46825 46825 355	Lamie Jersen 30834 30834 3084 30845 30845 30845 30845 30845 30845 40970

PRAIRIE CENTER TWP.

21

© Farm & Home Publishers, Ltd.

CLAY CO., SI



HISTORY

This farm located in the SE ¼ of Section 3, Garfield Township, Clay County was homesteaded by Erick Mepler.

The 1894, 1901, and 1912 Clay County Atlas lists Erick Messler as the owner.

The 1924 Clay County Atlas lists Oscar Messler as the owner.

The 1937, 1948, and 1956 Clay County Atlas lists Dan Bylander as the owner.

