

#### SITE INFORMATION

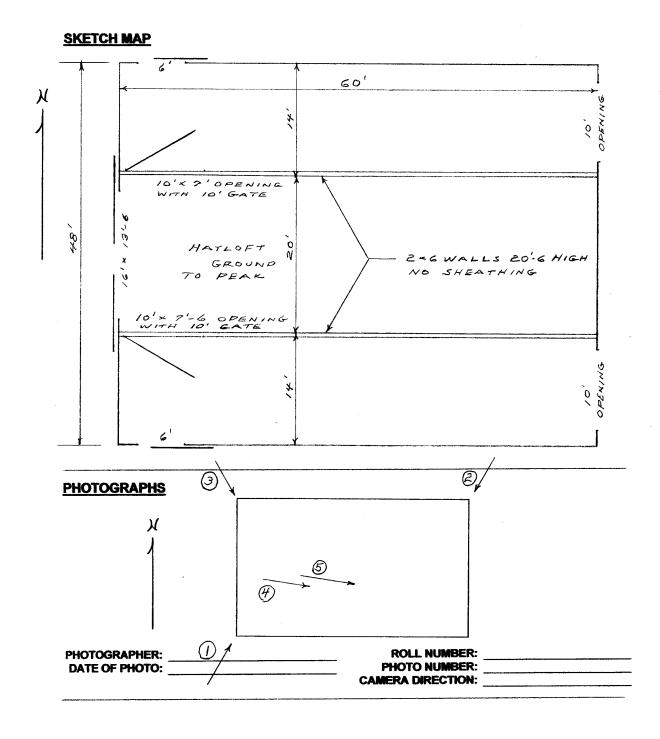
*SURVEY DATE: July 17, 2012			2	*ADDRESS:	6: 31418 452 <sup>nd</sup> Ave.						
*SURVEYOR: Jim Stone				*COUNTY:	Clay						
				*CITY:	Gayv	ille					
LOCATION DESCR	IPTION: F	rom inte	ersection of Sc	outh Dakota High	way 50	bi-p	ass	and	Sout	h Da	kota
Highway 19, West											
313 <sup>th</sup> Street, turn ri side	ght (West) 2	miles to	o 452 <sup>nd</sup> Ave., tu	ırn left (South) al	bout 1-3	3/4 m	iles,	on t	the le	eft (E	ast)
LEGAL DESCRIPT	ION: N ½ L	ots 1 &	2, NW 1/4, Exc.	S 242' of N 980'	of W 36	0' o	f N ½	Lo	t 2, N	IW 1	/4
31 - 93 - 53 Meckl	ing Twp.										
*QUARTER 1:	NW 1/4				: Calvin G. Hanson						
*QUARTER 2:			OWI	IER ADDRESS:	: 648 Augusta Circle						
*TOWNSHIP:	Meckling	<u> </u>		OWNER CITY:	Yankton						
*RANGE:	53		C	WNER STATE:	South Dakota						
*SECTION:	31			OWNER ZIP:	57078						
ACRES:	73.61			QUAD NAME:							
OWNER CODE 1:	Р										
OWNER CODE 2:	F S L	Р									
OWNER CODE 3:	F S L	Р									
HISTORIC SIGN	IIFICANCE										
*DOE:				REGISTER NAME:							
*DOE DATE:				MULTIPLE PR	OPERT	Y NA	ME:				
REASON INELIGIE	BLE:										
					_		GOF				
NOMINATION STATUS:				SIGNIFICANCE LEVEL 1: N S L SIGNIFICANCE LEVEL 2: N S L							
	TE LISTED:			SIGNII	FICANC	ELE	EVEL	. 2:	N	S	L
REFERENCI											
HISTORIC DISTRIC					RIA 1:						
	PERIOD:				RIA 2:						
					RIA 3:						
				CRITE	RIA 4:	Α	В	С	D		
SIGNIFICANCE NO	TES:										

### STRUCTURE DETAILS



SHPO ID:		<u></u>					
*PROPERTY NAME:							
OTHER NAME:							
CURRENT FUNCTION:	Beef cattle barn	FOUNDATIO	ON: Poured concrete				
CURRENT SUBFUNCTION:	Hay storage	ROOF MATERIA	Steel over cedar				
HISTORIC FUNCTION:	Beef cattle barn		PE: Gambrel				
HISTORIC SUBFUNCTION:	Hay storage	STRUCTURAL SYSTE					
matoric sobi oretion.	nay storage		LE: Gambrel roof barn				
		3111	Western feeder				
OCCUPIED:	Yes	TYI					
	Yes with		2x6, 1x6 drop				
ACCESSIBLE:	permission	WALI	LS: siding				
STORIES:	2	SIGNIFICANT PERSON:	Christian Nelson				
*DATE OF CONSTRUCTION:	1910 to 1920	CULTURAL AFFILIATION:	Danish				
ALTERED/MOVED NOTES: _	Original site. Steel	roofing installed over cedar sl	hingles on the roof and				
on the side walls. All windows have been covered.							
INTERIOR NOTES: Two 2x6	walla 20' 6" high in 1	4' from the outer wells 20 O C	' in contar of horn				
No sheathing on these walls of							
the peak. There are haylofts of							
OTHER NOTES: Windows w							
bracing, side hayloft floor jois							
with 1x6 #106 drop siding. Th	<u>ie 14' x 60' areas on tl</u>	ne North and South sides were	e for cattle, with a hayloft				
above.							
*PHYSICAL NOTES: Barn is	s in very good condition	on.					



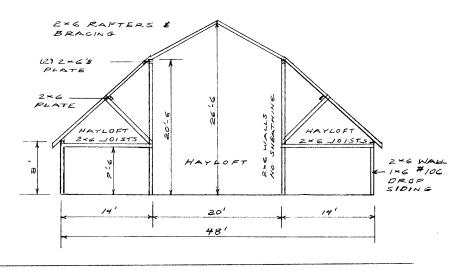


\* = REQUIRED FIELD

3



#### SKETCH MAP



#### **PHOTOGRAPHS**

PHOTOGRAPHER: DATE OF PHOTO:	ROLL NUMBER: PHOTO NUMBER: CAMERA DIRECTION:	

\* = REQUIRED FIELD

3





PHOTOGRAPHER: Jim Stone ROLL NUMBER:
DATE OF PHOTO: July 17, 2012 PHOTO NUMBER: 1
CAMERA DIRECTION: Looking NE, SW corner



PHOTOGRAPHER: Jim Stone ROLL NUMBER: DATE OF PHOTO: July 17, 2012 PHOTO NUMBER: 2
CAMERA DIRECTION: Looking SW, NE corner





PHOTOGRAPHER: DATE OF PHOTO:

Jim Stone July 17, 2012

**ROLL NUMBER: PHOTO NUMBER:** 

CAMERA DIRECTION: Looking SE, NW corner



PHOTOGRAPHER: DATE OF PHOTO:

Jim Stone July 17, 2012

**ROLL NUMBER: PHOTO NUMBER:** 

First floor, looking East, South 2x6 wall 20'-6"

CAMERA DIRECTION: high, supports the hip





PHOTOGRAPHER: DATE OF PHOTO: July 17, 2012

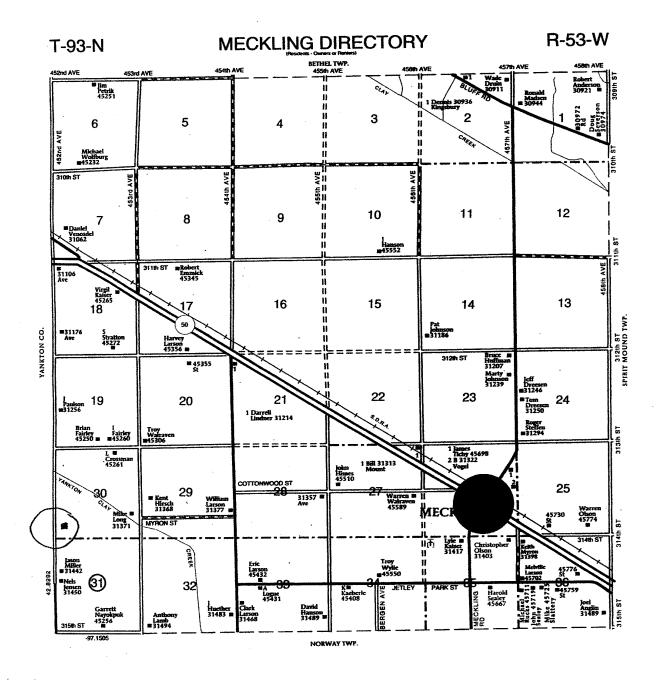
Jim Stone

**ROLL NUMBER: PHOTO NUMBER:** 

First floor, looking East, 20'-6" wall, diagonal bracing and East gable

CAMERA DIRECTION: end





CLAY CO., SD



### **HISTORY**

This farm, located in the N ½ of the NW ¼, Section 31, Meckling Township, Clay County was homesteaded by William Hampton.

The 1894 and 1901 Clay County Atlas lists John Dougherty as the owner.

The 1912, 1924 and 1937 Clay County Atlas lists Christ Nelson as the owner. The 1924 and 1937 Atlas show his name changed to Chris Nelson.

The 1948 and 1956 Clay County Atlas lists John Dougherty as the owner.

The Following Is From

### **Hay Country History**

### A Story of the Pioneers of the Gayville and Meckling, South Dakota Area

Jens C. Nielsen, born in 1838 married Ane Kjerstine Mortensen in Denmark and they had eight children: Mette, Rasmus, Maren, Neils, Martin, Christian, Suzanne (Mrs. Marinus Anderson) and Caroline. Ane died 1879 and Jens and his six youngest children came to America in the early eightys. They lived some years before coming to Dakota. Four of Jen's children lived in this area: Niels, Martin, Christian and Suanne. Jens Nielsen died in 1909 and was buried in the Danish Cemetery.

Christian Nielson married Matilda Jepsen (1869) of Denmark. They lived about a mile and a half from Neils and Martin and specialized in cattle feeding. They had no children, Matilda died in 1940 and Chris in 1945 and they are both buried in the Danish Cemetery.

Name was changed from Nielson to Nelson. Date of change is unknown.

