

#### **```SITE INFORMATION**

\*SURVEY DATE: March 12, 2014

\*SURVEYOR: Jim Stone

\*ADDRESS: 46186 300th Street

\*COUNTY: Clay

\*CITY: Centerville

LOCATION DESCRIPTION: From Vermillion, intersection of South Dakota Highway 50 bi-pass and South Dakota Highway 19, North 17 miles to 300th Street, turn left (West) about 1/8 mile, on the right (North) side.

LEGAL DESCRIPTION: S 555' of E 1,055' of the SE ¼, SE ¼, Exc Lot H2, 15 –95 – 52 Riverside Twp.

*QUARTER 1:	SE 1/4			OWNER NAME:	Mary E	E. W	hite					
*QUARTER 2:			OWN	IER ADDRESS:	46186	300 <sup>t</sup>	<sup>h</sup> Str	eet				
*TOWNSHIP:	Riverside			<b>OWNER CITY:</b>	Center	rville	•					
*RANGE:	52		0	WNER STATE:	South	Dak	ota					
*SECTION:				OWNER ZIP:	57014							
ACRES:	12.45			QUAD NAME:								
OWNER CODE 1:	Р											
OWNER CODE 2:												
OWNER CODE 3:												
HISTORIC SIGNI	FICANCE											
*DOE:				REGISTER N	AME:							
*DOE DATE:			MULTIPLE PR	ROPERT	Y N/	AME:	:					
					С	ATE	GOF	RY:				
NOMINATION STATUS:			SIGNIFICANCE LEVEL 1: N S L									
DATE LISTED:			SIGN	FICANC	ELE	EVEL	. 2:	Ν	S	L		
REFERENCE												
HISTORIC DISTRIC	T RATING:	C or	NC	CRITI	ERIA 1:	Α	В	С	D			
	PERIOD:			CRITI	ERIA 2:	Α	В	С	D			
				CRITI	ERIA 3:	Α	В	С	D			
				CRITI	ERIA 4:	Α	В	С	D			
SIGNIFICANCE NOT	TES:											

STRUCTURE DETAILS



SHPO ID:					
*PROPERTY NAME:					
OTHER NAME:					
CURRENT FUNCTION:	Vacant	FOUNDA	TION:	Poured concrete	
CURRENT SUBFUNCTION:	Storage	ROOF MATE	ROOF MATERIAL:		
HISTORIC FUNCTION:	Livestock barn	ROOF SH	ROOF SHAPE:		
HISTORIC SUBFUNCTION:	Hay and grain storage	STRUCTURAL SYSTEM:		Balloon framing	
		ST	TYLE:	Gable roof barn	
OCCUPIED:	Yes	1	TYPE:	Livestock barn	
ACCESSIBLE:	Yes with permission	WALLS:		2x4 studs, 1x10 shiplap and ½"x 6" cedar lap siding	
STORIES:	2	SIGNIFICANT PERSON:		B. S. Barton	
*DATE OF CONSTRUCTION:	1900 to 1910	ULTURAL AFFILIATION:		?	

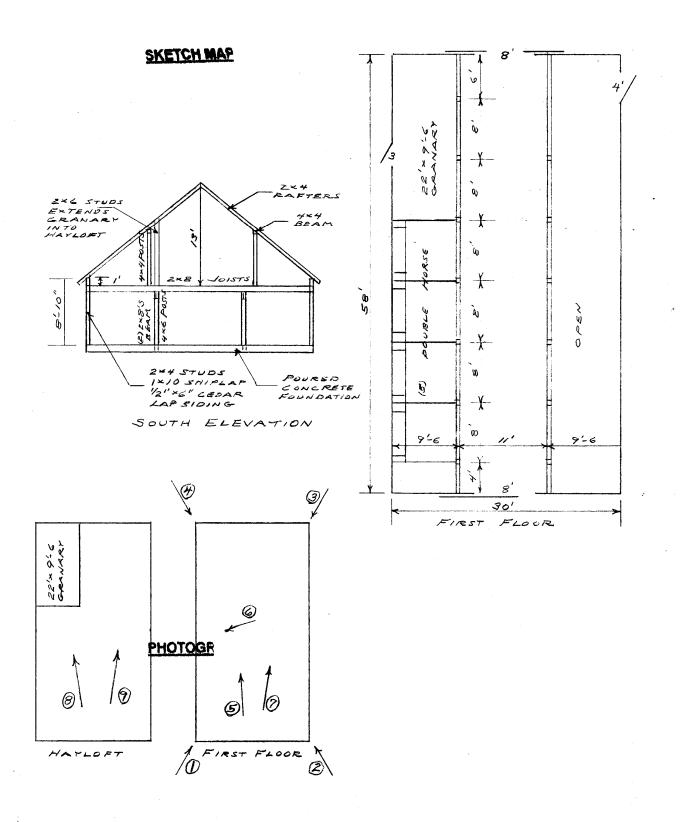
ALTERED/MOVED NOTES: <u>Moved from Section 22, just South across the road. Original studs were 7'.</u> Studs were spliced on the side to make an 8' 10" wall. Two rows of 4x6 posts with (2) 2x8's for a beam and 2x8 floor joists were added to make a hayloft. Horse stalls were added on the West side and a 22' x

9'- 6" granary was added on the west wall at the North end. Roof was covered with steel roofing. New concrete foundation was poured. Don't know year it was moved. Best guess is 1910 to 1920.

INTERIOR NOTES:Two rows of 4x6 posts, (2) 2x8's for beams and 2x8 floor joists for the hayloft floor.Five horse stalls along West wall.4' x 9'- 6" tack room in the SW corner and a 22' x 9'- 6" granary in theNW corner.Two rows of 4x4 posts and a (2) 2x4's beam support the center of rafters in the hayloft.OTHER NOTES:2X4 stud walls with 1x10 shiplap and ½"x 6" cedar lap siding.four light.Rafters are 2x4's.Two metal cupola's still on roof.One weather vane has a hog on it.

*PHYSICAL				
NOTES:	Barn is in fair condition.	*RESTRICTED:	Y or	Ν
*UTM EASTING:		_		
*UTM NORTHING:				
		-		






3





PHOTOGRAPHER: \_\_\_\_\_ DATE OF PHOTO: Jim Stone March 12, 2014 ROLL NUMBER: \_\_\_\_\_ PHOTO NUMBER: \_\_\_\_\_ CAMERA DIRECTION:

1 Looking NE, SW corner

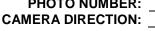






 PHOTOGRAPHER:
 Jim Stone
 ROLL NUMBER:

 DATE OF PHOTO:
 March 12, 2014
 PHOTO NUMBER:
 3



3 Looking SW, NE corner



CAMERA DIRECTION: Looking SE, NW corner





PHOTOGRAPHER: DATE OF PHOTO: \_\_\_\_\_\_ March 12, 2014

**Jim Stone** 

**ROLL NUMBER:** PHOTO NUMBER:

5
First floor, looking NW at
6x6 posts, (2) 2x8's
beam and 2x8 floor
joists, horse stalls on
West wall.

CAMERA DIRECTION: West wall.








PHOTOGRAPHER:Jim StoneDATE OF PHOTO:March 12, 2014

ROLL NUMBER: PHOTO NUMBER:

First floor, looking NE into the East side, any evidence of what was CAMERA DIRECTION: there is gone.

7





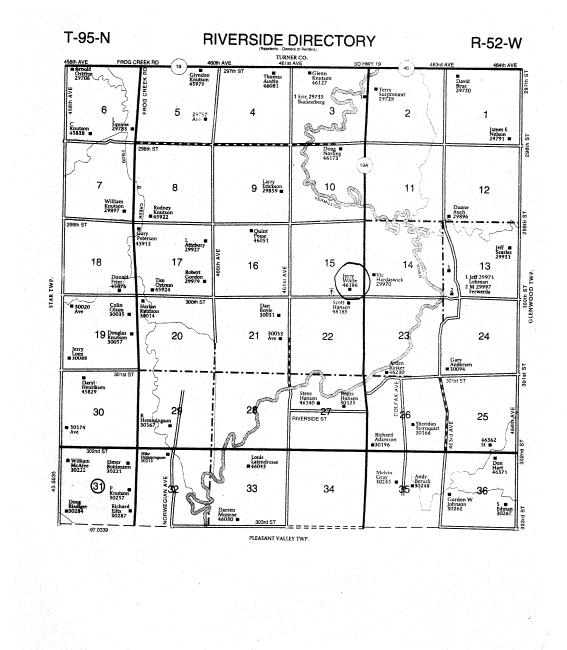


PHOTOGRAPHER: \_ DATE OF PHOTO: \_ Jim Stone March 12, 2014 ROLL NUMBER: PHOTO NUMBER:

9 Hayloft, looking NE. 4x4 posts and (2) 2x4's for a beam supporting 2x4

CAMERA DIRECTION: rafters.





© Farm & Home Publishers, Ltd.

35

CLAY CO., SD



# History

This farm located in the SE ¼ of Section 15, Riverside Township, Clay County was homesteaded by Moses Stanley.

The 1894 Clay County Atlas lists Mary Barton as the owner.

The 1901 and 1912 Clay County Atlas lists B. S. Barton as the owner.

The 1924 Clay County Atlas lists Ole Paulson as the owner.

The 1937, 1948 and 1956 Clay County Atlas lists B. A. Paulson as the owner.